

MRF GIS Solutions

Gary Zhang

MRF Geosystems Corporation

MRF Field GIS

- Consists of a field computer and MRF GIS Application
 - Field computer (Algiz 7)
 - Rugged Design
 - Windows 7
 - MRF GIS Application
 - Designed for field work
 - Easy to use
 - Web-GIS User Interface



MRF Field GIS

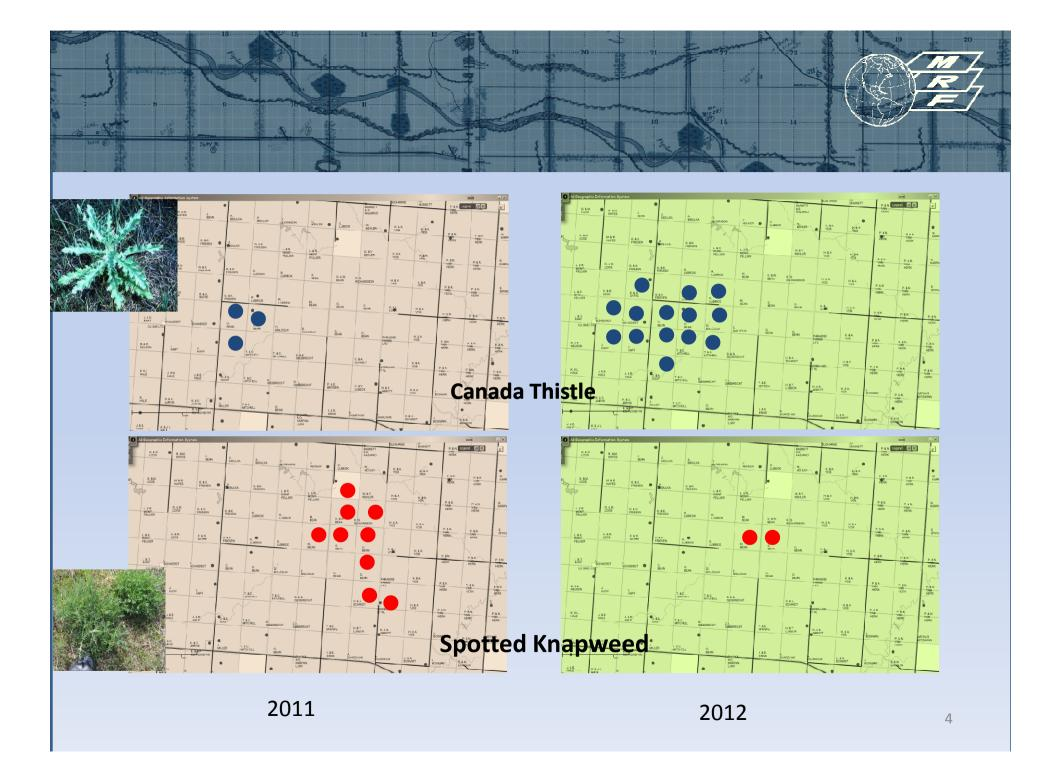
Weed inspection

- Display basic map layers (i.e. parcels and roads)
- Capture a weed polygon with the built-in GPS
- Take pictures of the weeds
- Record the weed, growth status, habitat, from a pre-defined pick lists
- Easily create a weed inspection report in pdf

Current customers:

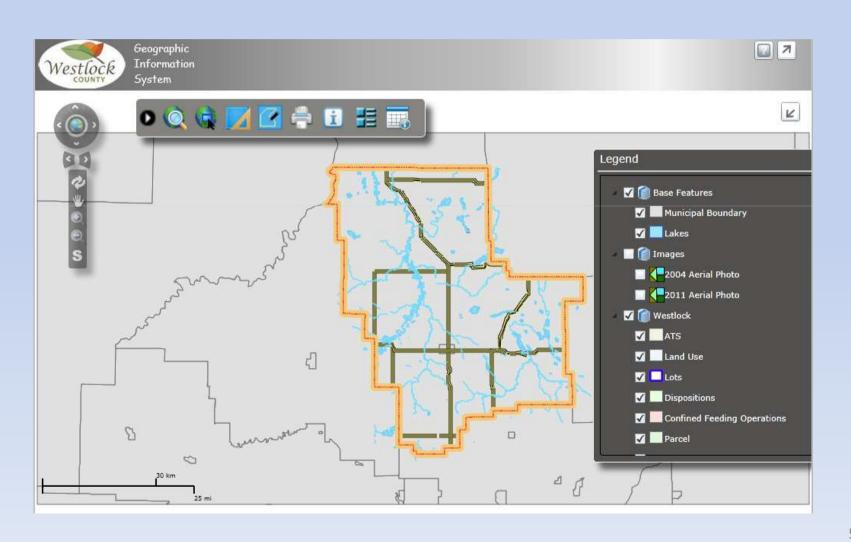
Saddle Hills county MD of Smoky River






MRF Web-based GIS Products







- Major GIS capabilities:
 - Search by Roll Number, LINC, Address, Owner's Name, etc.
 - View orthophoto, taxation, assessment and planning information
 - Measurement (distance and area)
 - Redlining (points, lines, polygons, labels)
 - Printing maps to PDF
- Supports Image/SVG/Silverlight/HTML5

MRF AVL Solution

- Track the locations of your vehicles
- Integrate with your Web-based GIS
 - Track each vehicle at 30 seconds interval
 - Use MRF's HTML5 Map Server for the master AVL web site
 - \$55/month per vehicle
 - 1 GB/month data plan
 - Hardware included



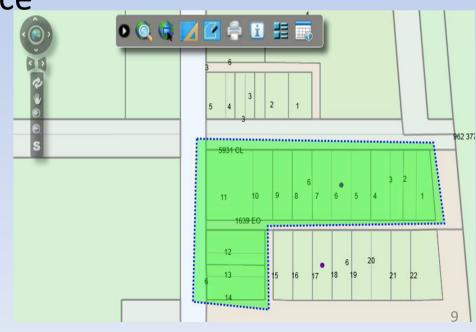
MRF Work Alone Safety Solution

- With the SPOT Satellite GPS Messenger, the MRF solution can support your work alone safety procedures
 - The supervisor can view all the employees' locations on a map
 - The supervisor can dispatch the nearest employee or resident to respond to an emergency
 - \$150 hardware one time fee
 - \$150 per year for tracking services
 - This solution can also be used by farmers



Emergency Notification Solution

- Integrate an autodialing system into GIS
- Simply drawing a polygon on the map and the system will send mass notification through
 - Short Message Service
 - Voice Call
 - 5000 calls/min
 - 9 cents per call



MRF Customers The Customers Th

Some of our customers

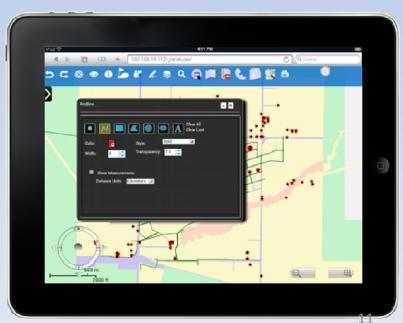
- Los Angeles County, CA, USA
- Orange County, CA, USA
- San Diego County, CA, USA
- City of Calgary, AB, Canada
- AltaLink, AB, Canada
- Palliser Regional Municipal Services, AB, Canada
- Parkland County, AB, Canada
- Westlock County, AB, Canada

— ...

MRF GIS Products and Services



- Products
 - MRF HTML5 Map Server
 Serves 2D vector maps to Internet
 Explorer, iPhone/iPad, and Android phones
- Services
 - GIS Consulting Services
 - Spatial Data Services



County of Grande Prairie

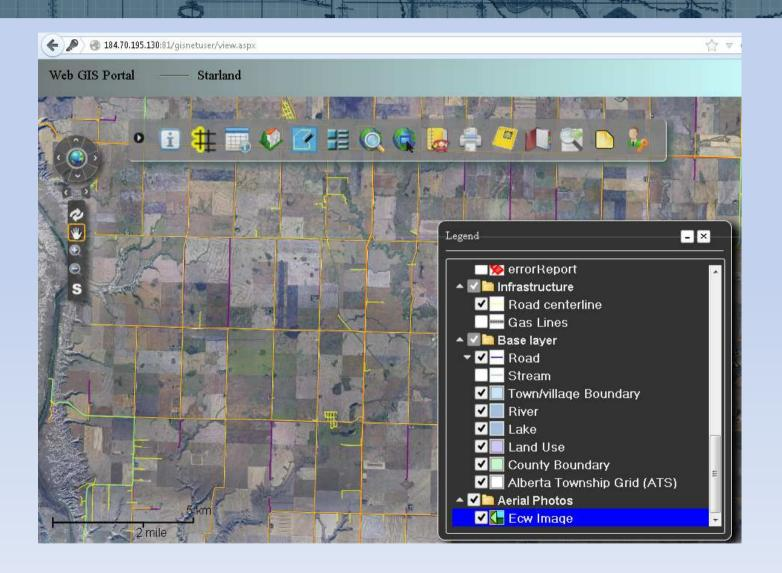




Centralized GIS Data Management

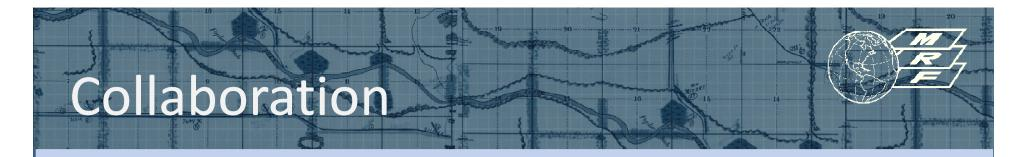
- Multilayer
- Business Report Viewer (Tax report, Assessment report, ...)

Palliser Regional Municipal Services



Palliser Regional Municipal Services

- Support all basic map functions
- Support Internet Explorer, iPhone/iPad, and Android phones
- Tourism Map (golf courses, trails, museums)
- Infrastructure Map



- MRF is looking for partners in India:
 - Resell MRF GIS Products
 - Team for GIS Projects
 - Jointly Develop New GIS Solutions